

SPECIAL THANKS GO TO:

Sue Cook, for asking for some original maps for the website.

Martin Durham, for making this product actually happen.

Julia Martin, for her excellent support, enthusiasm, and encouragement always.

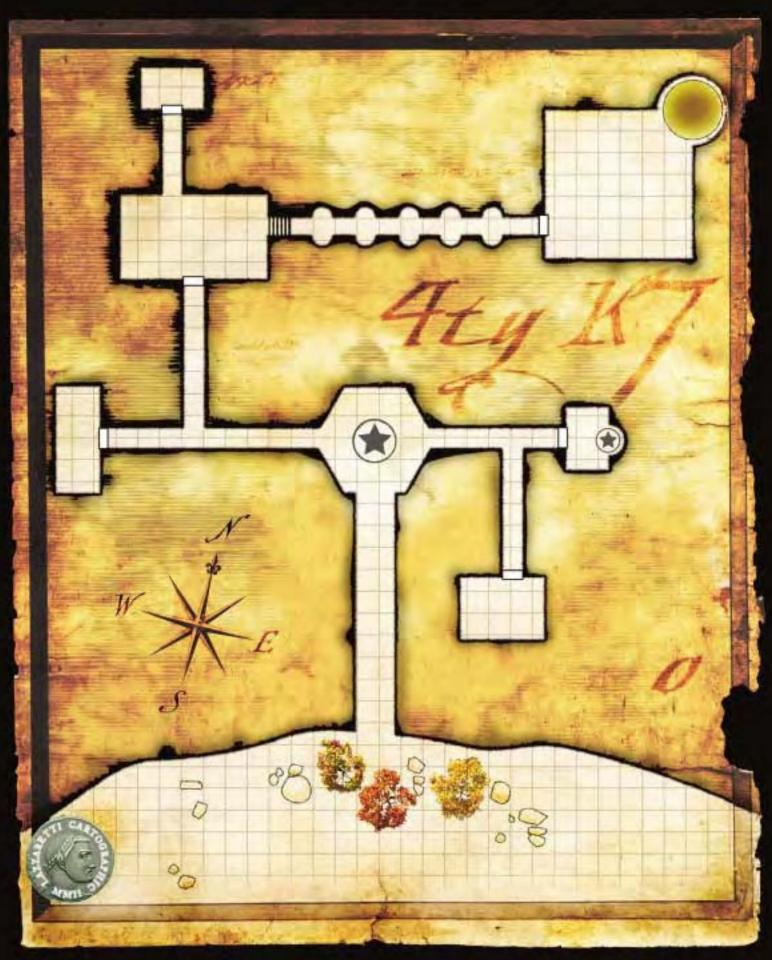
Dawn Murin, for keeping it real.

All Mary Consider:

There are in Thurston, \$20 Species, \$20 Messeen, Player's Handbook, Dengeon Master's Gode.

Without or 220 Court and their logic are students for Without of the Court, Inc., in the USA and other countries.


C2016 Without of the Court, Inc. Promission grained to photocopy for patterns! concurrence of our only AT rights transport.



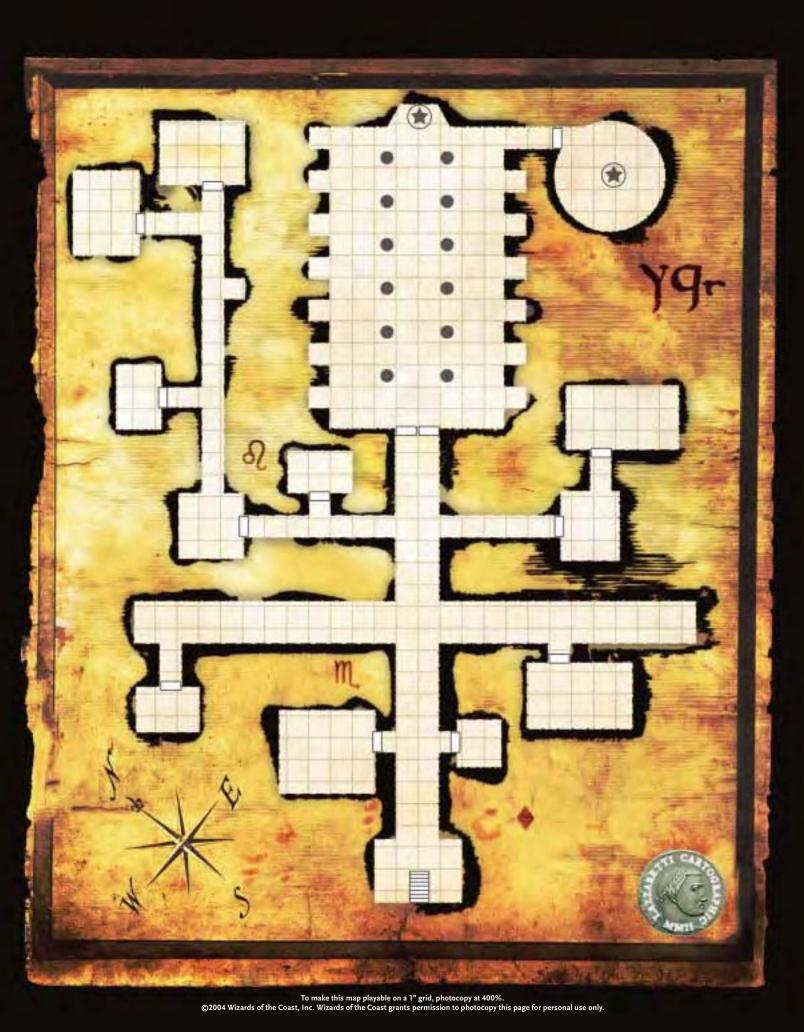
To make this map playable on a 1" grid, photocopy at 400%. ©2004 Wizards of the Coast, Inc. Wizards of the Coast grants permission to photocopy this page for personal use only.



To make this map playable on a 1" grid, photocopy at 400%. ©2004 Wizards of the Coast, Inc. Wizards of the Coast grants permission to photocopy this page for personal use only.



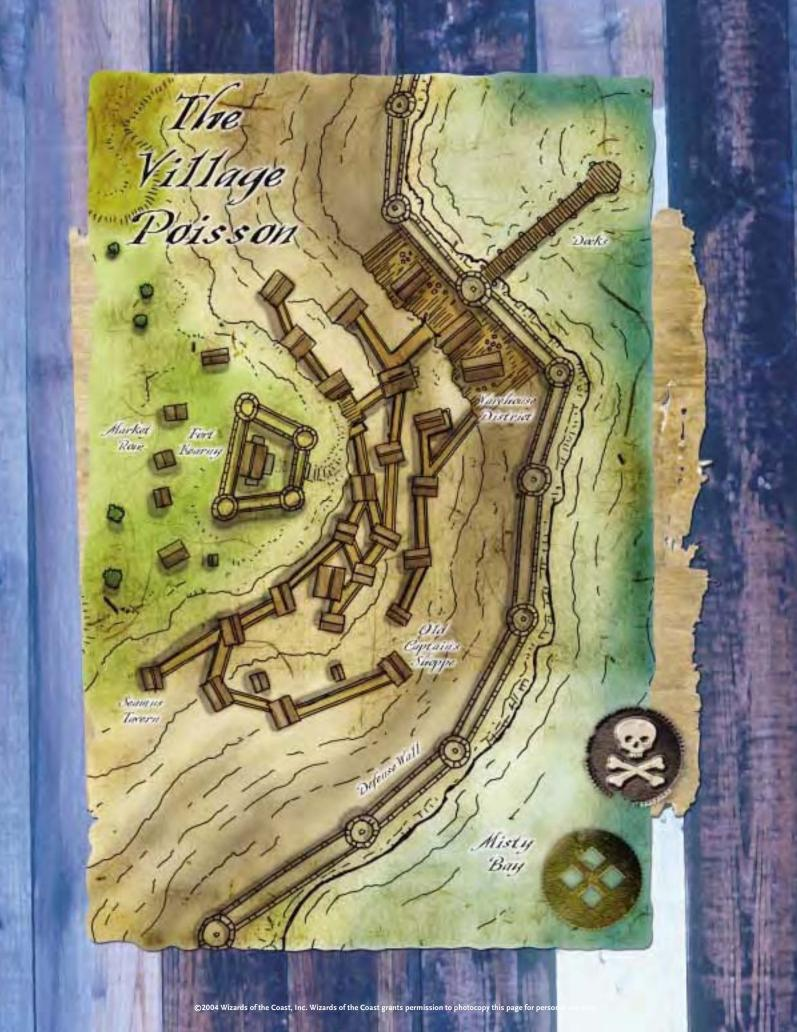
To make this map playable on a 1" grid, photocopy at 400%. ©2004 Wizards of the Coast, Inc. Wizards of the Coast grants permission to photocopy this page for personal use only.









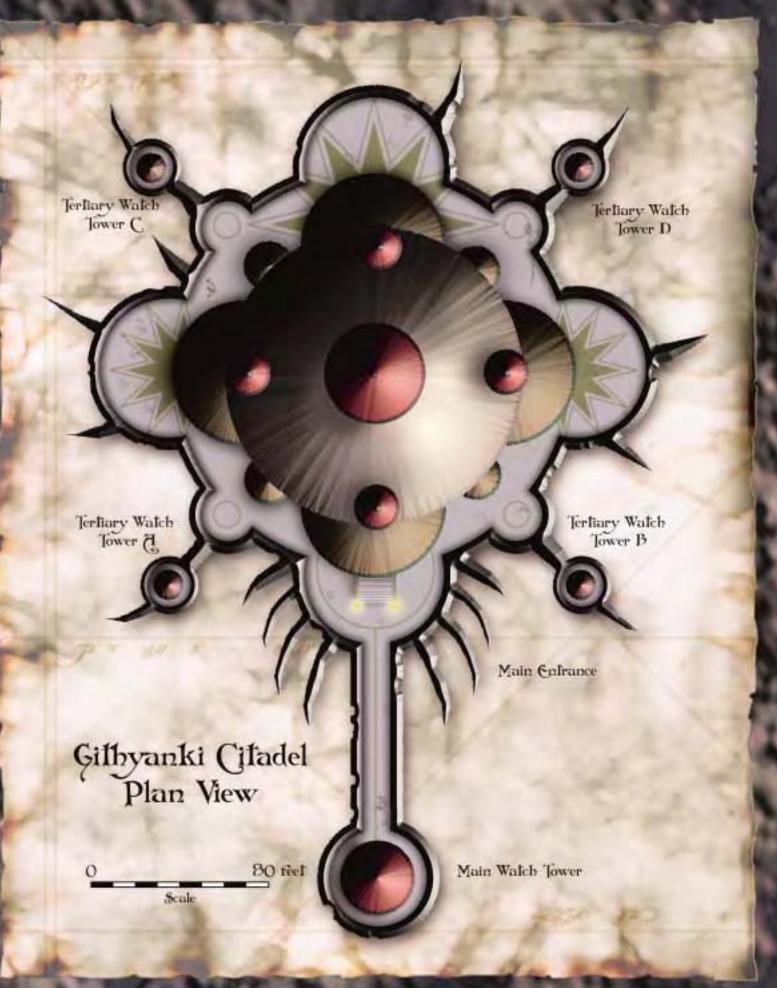
















Gifbyanki Cifadel Floor Sections

Third Floor



Central Tower **Jower**



Central Tower Upper




5 feet 10 feel Scale

M (455







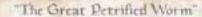


Typical Direttings 10 L. study 2. main room 3. bedroom #1 4. bedroom #2 5. shared storage and pantry 6. main room 7. banquet room 8. study 9. bedroom #3 10. bedroom #4 Jell Crobb. Corregration

Dwellings

inhabitants nestled within the strong roots of the giant banyon-reduced.





Tunnel Bridge (plan view) over the Catherine River

Tunnel Bridge over the Catherine River

Merchants Row is a welcome sight for weary travelers, for here one can purchase most anything, including the secrets of the subterranean kingdom.

Merchants Row

Gate Keep

Portcullis

Entrance

Gate Keep

Entrance

Portcullis

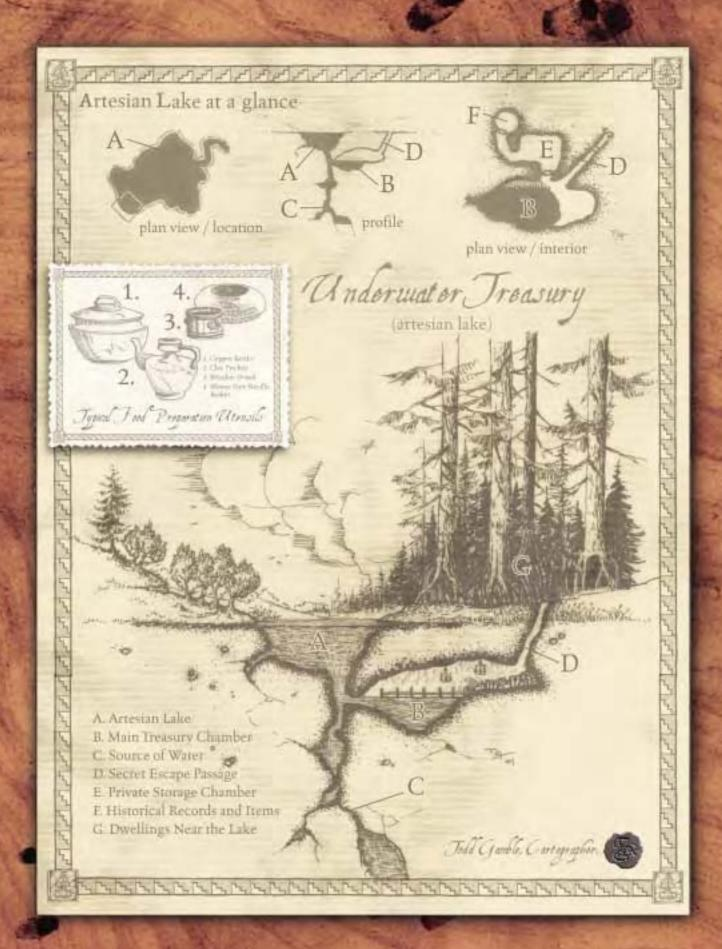
Passage Leading Up and Over

The "Great Arch" of the "Great Petrified Worm" forms a natural bridge over the deep waters of the Catherine River. The tunnels within the arch are the result of the petrification of the worm's digestive system. Very little modification was needed to create a wide and safe enough passage for the many travelers, traders and wagons that pass through this bridge.

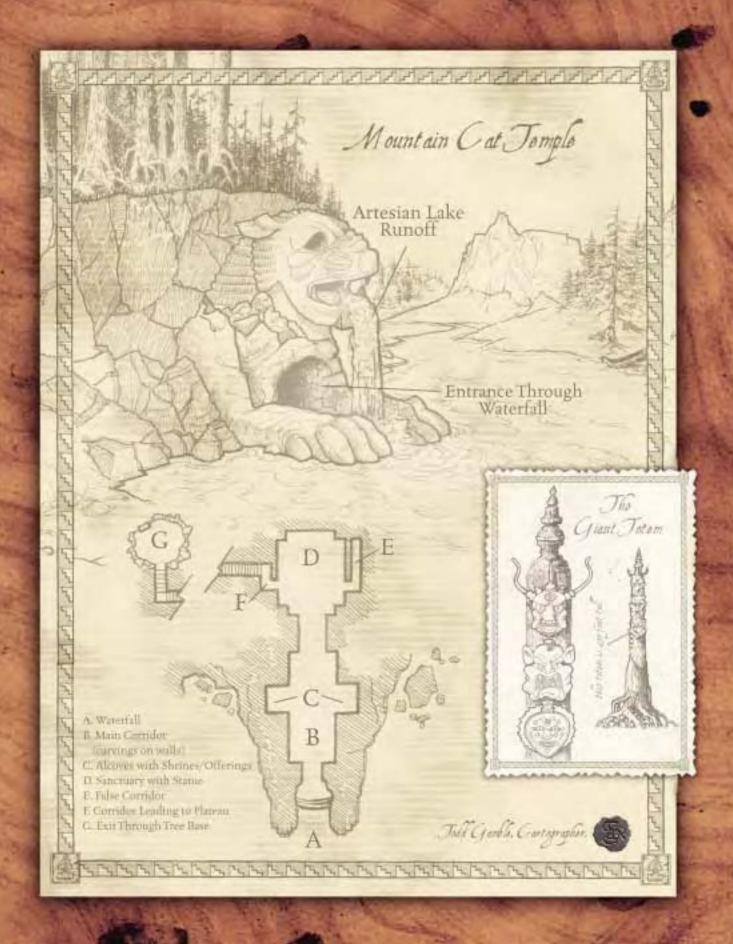
Map Created and Drawn By Todd Camble, Cartographer.





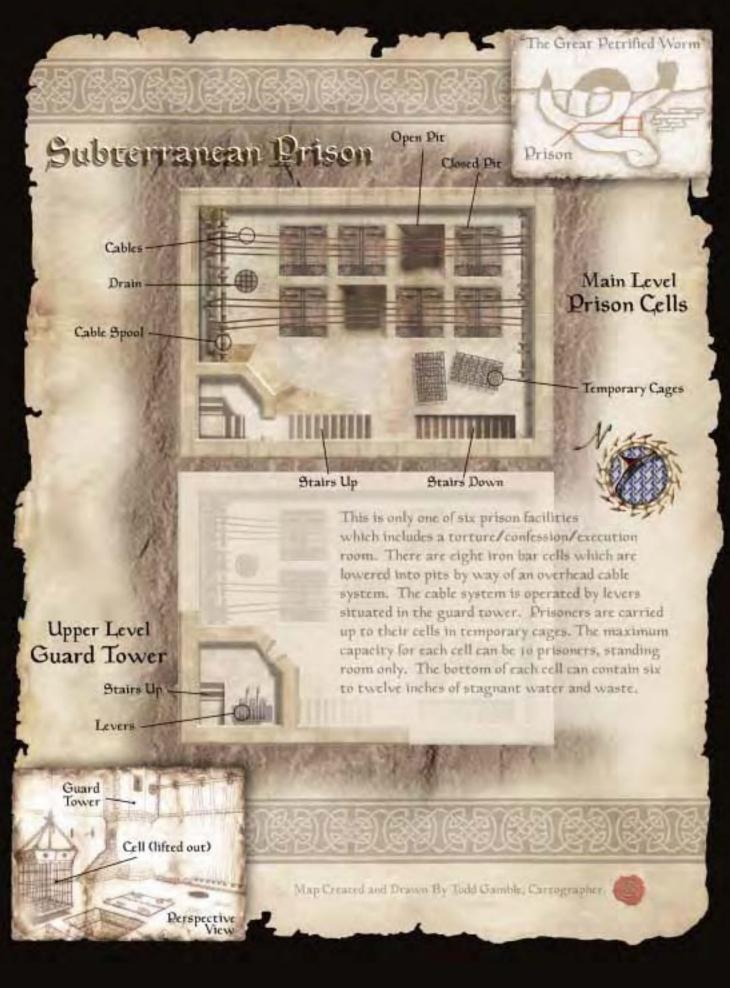

















Salt Mine Level 5

Salt Mine Level 5

Mine Elevator

Abandoned Mine Cart Tracks

Caplosives

Explosives

- Salt Pile

Mine Clevator

There are seven levels to the subterranean salt mining operation.

All of the salt deposits are found outside of the Great Petrified Worm area. The local story is that the salt is what killed the great worm moments before the cataclysmic mud flow from the last large eruption of Mount Charles. Level 5 is no longer used for mining and is primarily used only for storing large piles of salt. Beware, there are very old, salt-encrusted crates containing explosives lying around the mines that are extremely unstable.

Map Created and Drawn By Told Gamble, Cartographer,



